

State Street Village

Combined Planning Commission and City Council Meeting

May 10, 2022

Village Partners

Project Goals

- Increase supply and diversity of housing in Downtown
- A walkable neighborhood that encourages activity and promotes improved physical health
- Create public spaces that foster shared experiences and social connections
- Improve local air quality by significantly reducing household GHG emissions
- Make space for great local business and restaurants to thrive
- Support existing businesses in Downtown and on State Street







Welcome to State Street Village

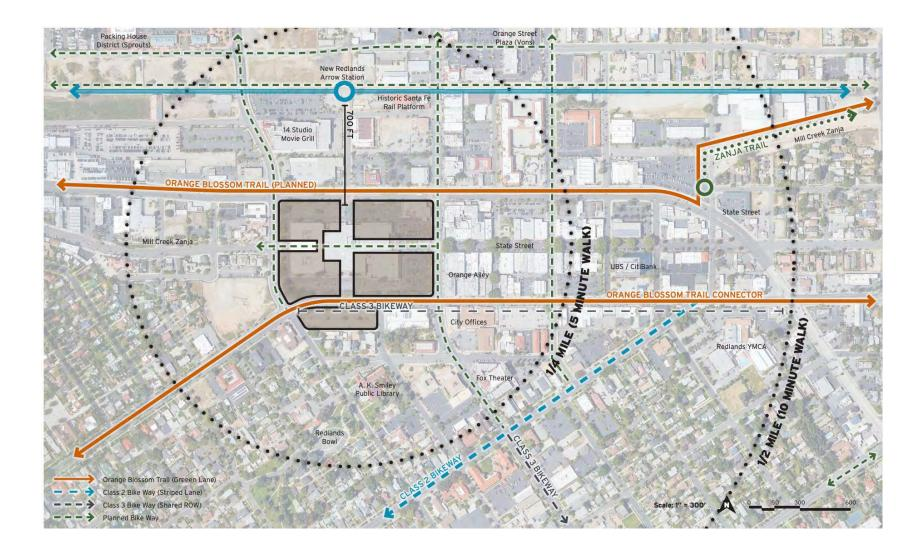


•Large Pedestrian Public Plaza Framed by Outdoor Cafes

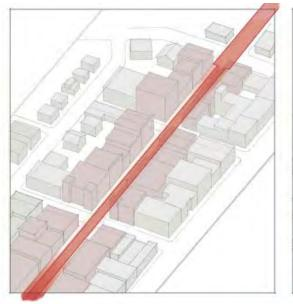
•Local & Regional Retail & Restaurants

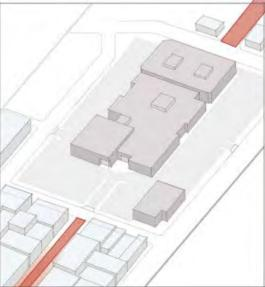
•High Quality & Walkable Housing Including Single Level Stacked Flats

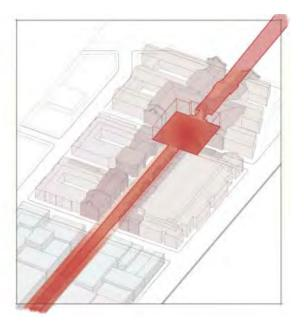
- •Office Space for Local Business
- •Rooftop Restaurant
- Pedestrian Paseos
- •Structured, Off-Street Parking



Transportation Diagram







State Street Pre - 1975

Redlands Mall 1975 - Present

State Street Restored

EXISTING SITE CONDITION



PRECEDENTS



Fox Theater



AK Smiley Library



US Post Office



Orange Street and the Academy of Music Building 1905



State Street Village in context

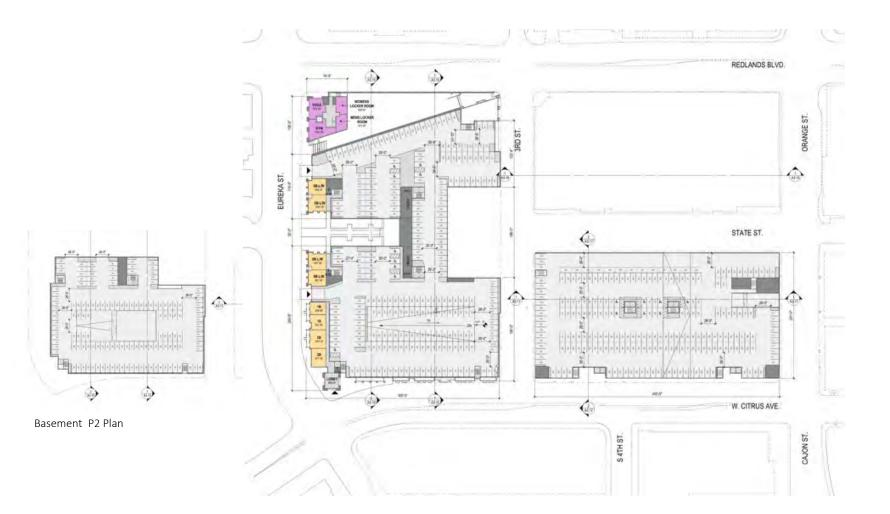
HISTORIC BLOCK PATTERN



Six blocks each with multiple parcels Note the location of the Zanja



A variety of landscaping provides shade and creates intimate courtyard spaces



Basement and Lower Ground Level Plans



Ground Level Plan



Second, Third Floor Plans



Fourth Floor Plan





State Street Village Plaza









State Street 1955

State Street 2025



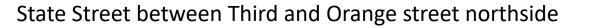




State Street between Third and Orange Streets



Revised





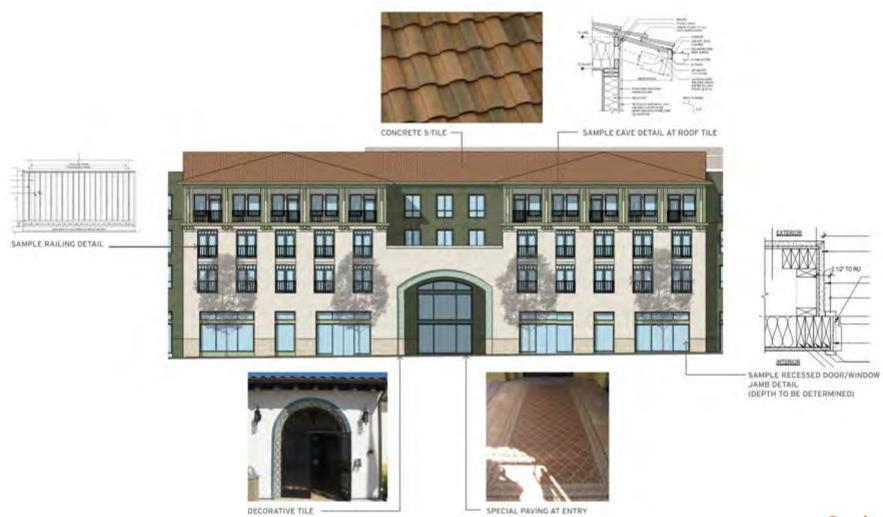
Paseo at State Street facing north



Umbrella Alley



View of State Street From Paseo



Revised



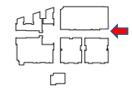
State Street between Third and Orange street northside



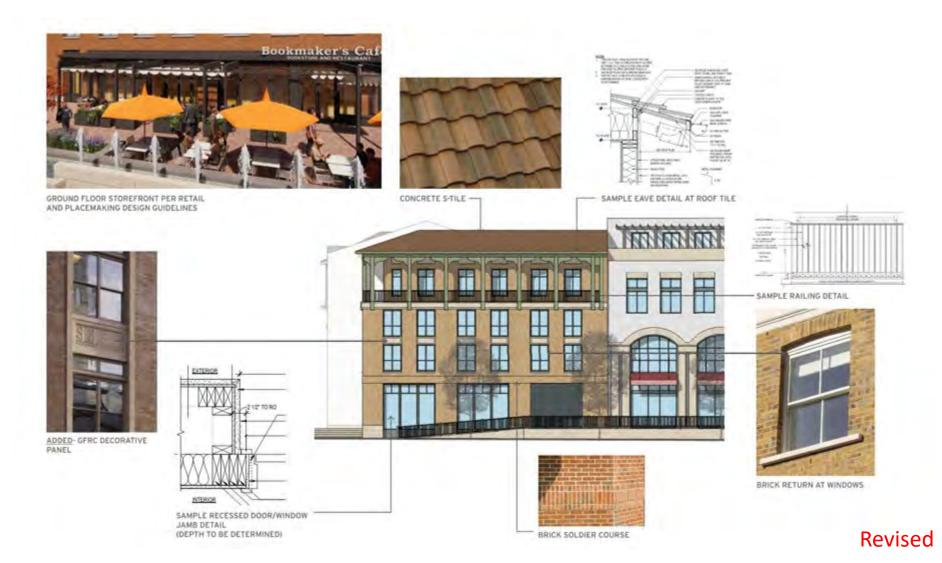
Orange Street at State Street facing west







Orange Street at State Street facing west





Orange Street at State Street





Orange Street at Redlands Boulevard





Orange Street at Redlands Boulevard



National Bank



Redlands Boulevard between Orange and Third Streets





Revised



Redlands Boulevard at Orange Street



Revised



Redlands Boulevard at Third Street





Redlands Boulevard at Third Street facing east



Redlands Boulevard at Third Street facing east





CUP SUBMITTAL

CUP SUBMITTAL - REVISED

ALTERNATE 2 + PREFERRED

Preferred

Redlands Boulevard at Third Street tower options



Redlands Boulevard at Third Street preferred option



Redlands Boulevard at Third Street facing west





Redlands Boulevard at Third Street facing west







La Jolla Women's Club San Diego Irving Gill 1914 Santa Fe Depot Redlands Arthur Brown Jr 1910 Beach Chalet San Francisco Willis Polk 1910

Precedents



Redlands Santa Fe Depot, Arthur Brown Jr architect 1910



REVISED 5.02.22

Revised



ORIGINAL






REVISED 5.02.22

Revised



B1 REDLANDS BOULEVARD (DETAIL)



REVISED 5.02.22

Revised






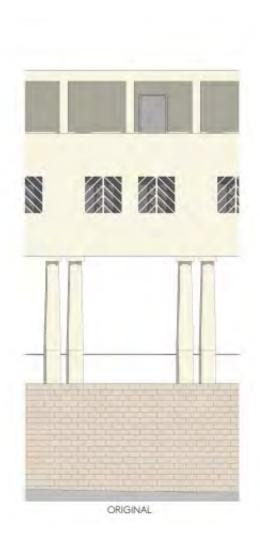
ARCADE AND LOGIA BEACH CHALET, WILLIS POLK ARCHITECT 1915



B1 REDLANDS BOULEVARD (DETAIL)



REVISED 5.02.22 Revised







Redlands Boulevard at Eureka Street showing the Lantern Building





REVISED 5.02.22

Revised



ORIGINAL

Eureka Street





REVISED 5.02.22

Parking entrance Garden Walk Parking entrance

Revised

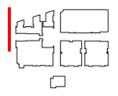
Eureka Street



B3 EUREKA STREET (DETAIL)



B1 / B3 Eureka Street Elevation



B3 EUREKA STREET (DETAIL)

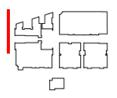



REVISED 05.02.22

Revised

A. 27

B1 / B3 Eureka Street Elevation



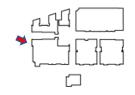


Eureka Street at State Street facing east





The Garden Walk, Eureka Street at State Street facing east







Portals



UCLA Weyburn Terrace

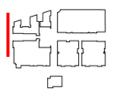
B1 EUREKA STREET (DETAIL)





Revised

Eureka Street Elevation



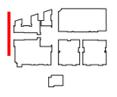
B1 EUREKA STREET (DETAIL)



REVISED 05.02.22

Revised

Eureka Street Elevation





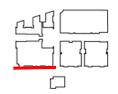
REVISED 5.02.22

Revised



ORIGINAL

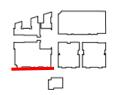
Citrus Avenue between Eureka Street and Third Street





REVISED 5.02.22

Revised



Citrus Avenue between Eureka Street and Third Street

B1 CITRUS AVENUE (DETAIL)



RESIDENTIAL WINDOW GATHER WITH FORMED SILL DETAILING



REVISED 5.02.22

Revised



OXIDIZED COPPER SHEET DOME



Citrus Avenue at Eureka Street

B1 CITRUS AVENUE (DETAIL)



Revised

Citrus Avenue between Eureka Street and Third Street





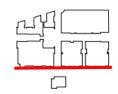
REVISED 5.02.22

Revised



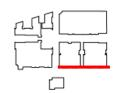
ORIGINAL

Citrus Avenue between Eureka Street and Orange Street





Citrus Avenue between Third Street and Orange Street





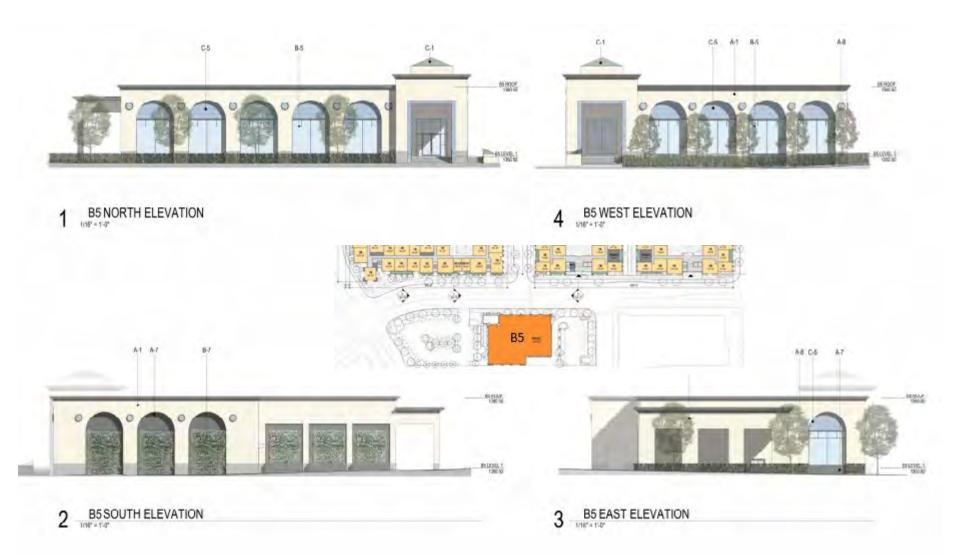
Orange Street at Citrus Avenue facing north







Orange Street at Citrus Avenue facing north



CVS store elevations





University of Redlands



LDS Temple



Redlands Post Office

'Redlands Landmarks'



Third St Gateway



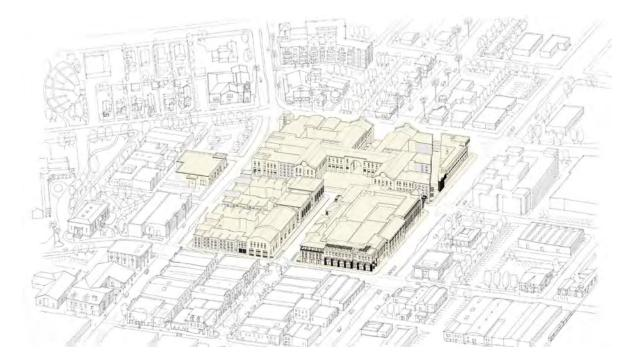
Redlands at Eureka St



Eureka at Citrus Ave

PROJECT DATA

11.15-acre site
700 dwelling units
+/-72,000 sq ft retail
+/-12,000 sq ft offices
1,325 parking spaces
16,000 sq ft Plaza
10,000 sq ft Garden Walk





Parking Management

- Each Block Provides Parking
- Unbundled Parking
- Shared Parking in B2 Structure
- Time-Restricted On-Street Spaces
- Cloud-Based Management of Structures

Parking by Block

- Building 1 & 3: Subterranean Residential Parking
- Building 2: Above-Ground Shared Parking Structure
- Building 4A&4B: Subterranean Residential Parking

Placemaking Goals

- Create inviting and experiential public realm
- Attention to pedestrian scale at sidewalk level
- Provide a variety of storefront designs
- Curate a rich palette of amenities along promenades and pathways
- Celebrate art in pedestrian gathering spaces
- Varied and welcoming outdoor dining zones
- Authentic and expressive signage
- Craft a place that is for everyone "everyone's favorite place to be"









Public Realm

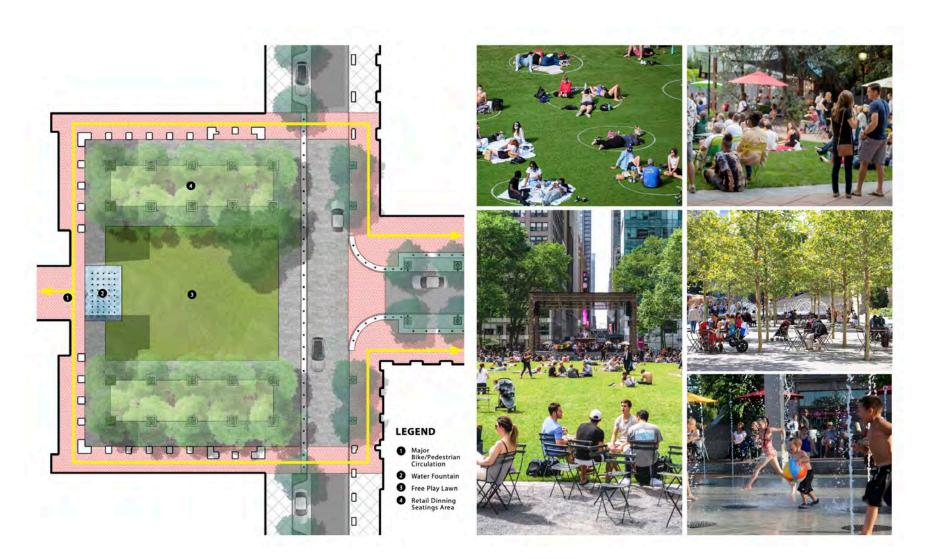








Amenities



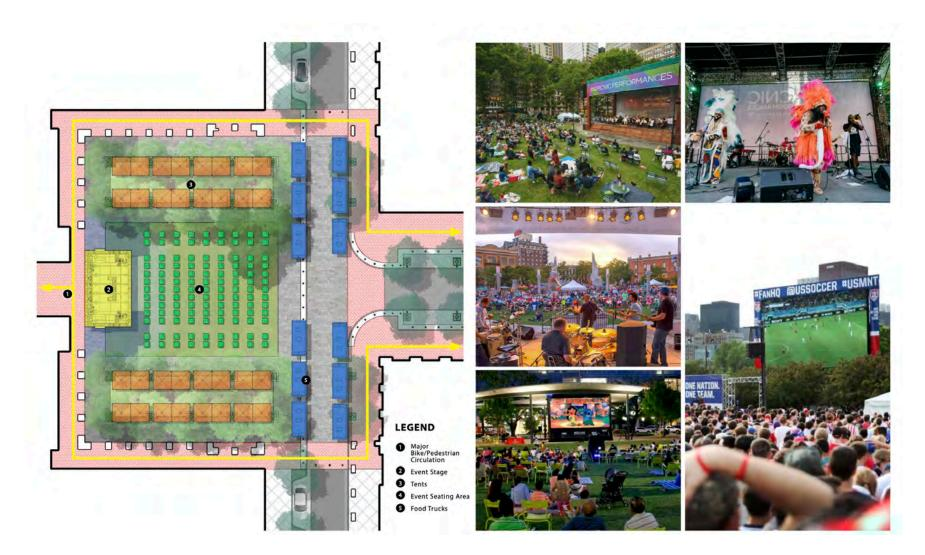
Public Space Diagram: Every Day Free Play Plaza



Public Space Diagram: Market



Public Space Diagram: Seasonal Events



Public Space Diagram: Entertainment

Community Benefits

- Reclaim Lost State Street
- Historic Precedent
- Public Plaza
- Support State Street Businesses
- Structured Parking
- Rooftop Restaurant
- Local & Regional Retail and Office
- Walkable Housing
- Economic Impact







Thank you!

Visit our project website at <u>www.StateStreetVillage.com</u> Follow us on Instagram @StateStreetVillageRedlands